

County: WAUKESHA

Lake Name: PHANTOM LAKE

**WBIC:** 766000 **Survey Year:** 2017

Benjamin Heussner - Eagle - (414) 303-0109

Lake Characteristics Lake Type: DEEP LOWLAND DRAINAGE

8

Acres: 107 Shoreline miles: 2.1 Maximum Depth (feet): 29

Survey Information

Survey Dates: Apr 27, 2017 to May 11, 2017

Gear Types: BOOM SHOCKER Survey Type: FISHERIES ASSESSMENTS LAKES

LATE SPRING BASS PAN

WDNR Survey ID: 515086211

### **BLACK CRAPPIE**

# **Electrofishing Relative Abundance**

Total Catch: 2

Miles of Electrofishing: 0.5

Catch per mile: 4.00

# Proportional Size Distribution (PSD)

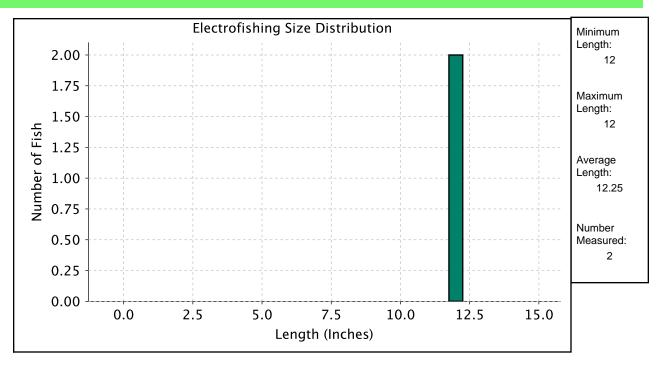
(For All Days of Electrofishing)

Stock Size (in): 5 Quality Size (in):

Measured Fish Count: 2
Count of Fish >= Stock Size: 2

Count of Fish >= Quality Size: 2

PSD<sub>8</sub>: Too few fish





County: WAUKESHA

Lake Name: PHANTOM LAKE

**WBIC:** 766000 Survey Year: 2017

WDNR Fish Biologist Contact Information

Benjamin Heussner - Eagle - (414) 303-0109

**Lake Characteristics** Lake Type: DEEP LOWLAND DRAINAGE

> 107 Maximum Depth (feet): Acres: Shoreline miles: 2.1 29

**Survey Information** 

Apr 27, 2017 Survey Dates: to May 11, 2017

63

Gear Types: **BOOM SHOCKER** Survey Type: FISHERIES ASSESSMENTS LAKES

LATE SPRING BASS PAN

WDNR Survey ID: 515086211

# **BLUEGILL**

# **Electrofishing Relative Abundance**

Total Catch: 213

Miles of Electrofishing: 0.5

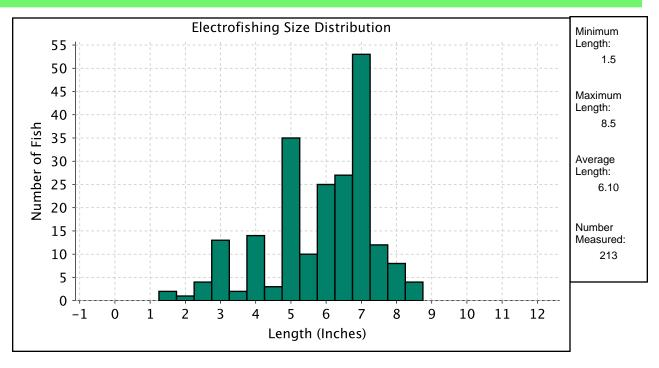
PSD<sub>6</sub>:

Catch per mile: 425.74

# Proportional Size Distribution (PSD)

(For All Days of Electrofishing)

Stock Size (in): 3 6 Quality Size (in): 213 Measured Fish Count: Count of Fish >= Stock Size: 206 Count of Fish >= Quality Size: 129





County: WAUKESHA

Lake Name: PHANTOM LAKE

**WBIC:** 766000 **Survey Year:** 2017

WDNR Fish Biologist Contact Information

Benjamin Heussner - Eagle - (414) 303-0109

Lake Characteristics Lake Type: DEEP LOWLAND DRAINAGE

Acres: 107 Shoreline miles: 2.1 Maximum Depth (feet): 29

Survey Information

Survey Dates: Apr 27, 2017 to May 11, 2017

Gear Types: BOOM SHOCKER Survey Type: FISHERIES ASSESSMENTS LAKES

LATE SPRING BASS PAN

WDNR Survey ID: 515086211

# **LARGEMOUTH BASS**

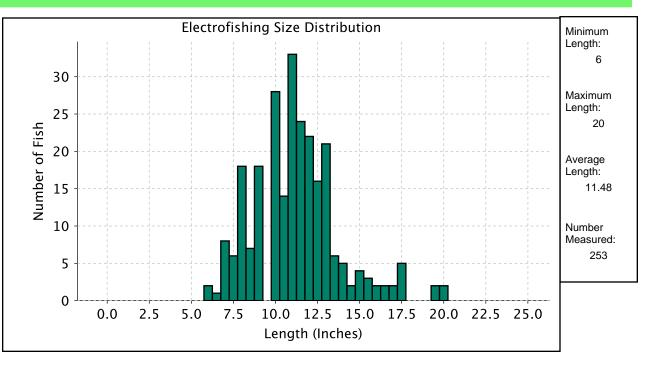
# Electrofishing Relative Abundance Total Catch: 253

Miles of Electrofishing: 7.25

Catch per mile: 34.90

# Proportional Size Distribution (PSD) (For All Days of Electrofishing)

Stock Size (in): 8 Quality Size (in): 12
Measured Fish Count: 253
Count of Fish >= Stock Size: 236
Count of Fish >= Quality Size: 94
PSD 12: 40





County: WAUKESHA

Lake Name: PHANTOM LAKE

**WBIC:** 766000 **Survey Year:** 2017

WDNR Fish Biologist Contact Information

Benjamin Heussner - Eagle - (414) 303-0109

Lake Characteristics Lake Type: DEEP LOWLAND DRAINAGE

Acres: 107 Shoreline miles: 2.1 Maximum Depth (feet): 29

Survey Information

Survey Dates: Apr 27, 2017 to May 11, 2017

Gear Types: BOOM SHOCKER Survey Type: FISHERIES ASSESSMENTS LAKES

LATE SPRING BASS PAN

WDNR Survey ID: 515086211

### **NORTHERN PIKE**

# Electrofishing Relative Abundance

Total Catch: 23

Miles of Electrofishing: 7.25

Catch per mile: 3.17

# Proportional Size Distribution (PSD)

(For All Days of Electrofishing)

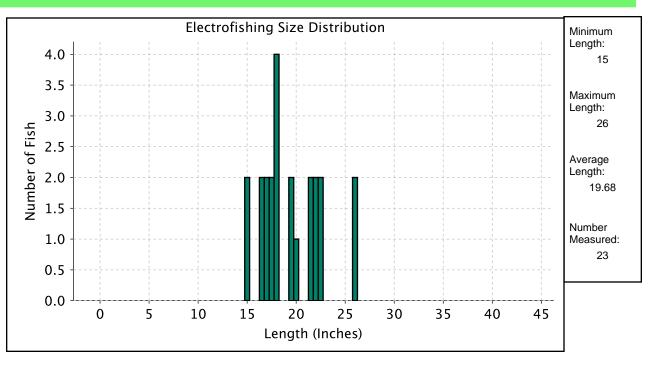
Stock Size (in): 14 Quality Size (in): 21

Measured Fish Count: 23

Count of Fish >= Stock Size: 23

Count of Fish >= Quality Size: 8

PSD <sub>21</sub>: Too few fish





County: WAUKESHA

Lake Name: PHANTOM LAKE

**WBIC:** 766000 **Survey Year:** 2017

WDNR Fish Biologist Contact Information

Benjamin Heussner - Eagle - (414) 303-0109

Lake Characteristics Lake Type: DEEP LOWLAND DRAINAGE

Acres: 107 Shoreline miles: 2.1 Maximum Depth (feet): 29

Survey Information

Survey Dates: Apr 27, 2017 to May 11, 2017

Gear Types: BOOM SHOCKER Survey Type: FISHERIES ASSESSMENTS LAKES

LATE SPRING BASS PAN

WDNR Survey ID: 515086211

## **PUMPKINSEED**

# **Electrofishing Relative Abundance**

Total Catch: 17

Miles of Electrofishing: 0.5

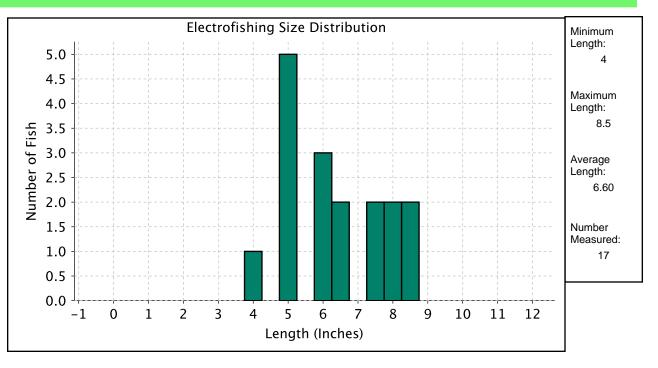
Catch per mile: 33.98

# Proportional Size Distribution (PSD)

(For All Days of Electrofishing)

Stock Size (in): 3 Quality Size (in): 6
Measured Fish Count: 17
Count of Fish >= Stock Size: 17
Count of Fish >= Quality Size: 11

PSD<sub>6</sub>: Too few fish





County: WAUKESHA

Lake Name: PHANTOM LAKE

**WBIC:** 766000 **Survey Year:** 2017

WDNR Fish Biologist Contact Information	١
---	---

Benjamin Heussner - Eagle - (414) 303-0109

Lake Characteristics Lake Type: DEEP LOWLAND DRAINAGE

Acres: 107 Shoreline miles: 2.1 Maximum Depth (feet): 29

**Survey Information** 

Survey Dates: Apr 27, 2017 to May 11, 2017

Gear Types: BOOM SHOCKER Survey Type: FISHERIES ASSESSMENTS LAKES

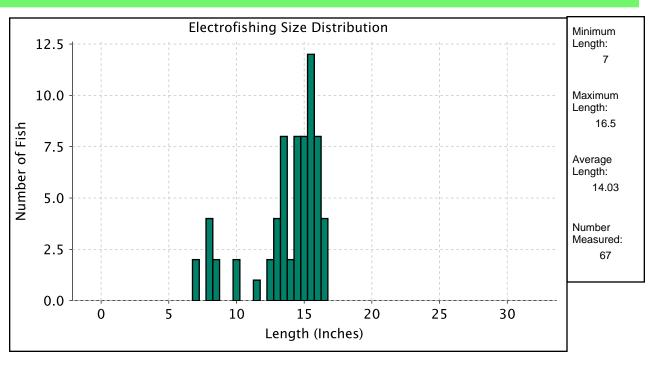
LATE SPRING BASS PAN

WDNR Survey ID: 515086211

# **WALLEYE**

# Total Catch: 67 Miles of Electrofishing: 7.25 Catch per mile: 9.24

Proportion	al Si	ze Distribution (PSD)		
(For All Days of Electrofishing)				
Stock Size (in):	10	Quality Size (in):	15	
Measured Fish Count:				
Count of Fish >= Stock Size:				
Count of Fish >= Quality Size:			32	
PSD 15 :			54	





County: WAUKESHA

Lake Name: PHANTOM LAKE

**WBIC:** 766000 **Survey Year:** 2017

WDNR Fish Biologist Contact Information

Benjamin Heussner - Eagle - (414) 303-0109

Lake Characteristics Lake Type: DEEP LOWLAND DRAINAGE

Acres: 107 Shoreline miles: 2.1 Maximum Depth (feet): 29

Survey Information

Survey Dates: Apr 27, 2017 to May 11, 2017

Gear Types: BOOM SHOCKER Survey Type: FISHERIES ASSESSMENTS LAKES

LATE SPRING BASS PAN

WDNR Survey ID: 515086211

# **YELLOW PERCH**

# **Electrofishing Relative Abundance**

Total Catch: 13

Miles of Electrofishing: 0.5

Catch per mile: 25.98

# Proportional Size Distribution (PSD)

(For All Days of Electrofishing)

Stock Size (in): 5 Quality Size (in): 8
Measured Fish Count: 13
Count of Fish >= Stock Size: 7
Count of Fish >= Quality Size: 2

PSD<sub>8</sub>: Too few fish

